# MONETHE !



October 2020







#### Acknowledgments

MoveHP is made possible through the volunteer efforts and input from dedicated members of the Highland Park community.

#### Move HP Steering Committee

Lenny Xavier
Transportation Advisory Group

Peggy Laemle Transportation Advisory Group

**Phil Kaplan** Bike Walk Advisory Group

Marliss Levin Bike Walk Advisory Group

**Stuart Senescu** Bike Walk Advisory Group

**Brent Ross**Bike Walk Advisory Group

**Amalia Schwartz, Senior Planner** Park District of Highland Park

City of Highland Park
Department of Community Development
1150 Half Day Road
Highland Park, Illinois 60035
847.432.0867

## WEHPK

#### **City of Highland Park**

Mayor Nancy R. Rotering

City Council
Anthony E. Blumberg
Michelle Holleman
Daniel A. Kaufman
Alyssa Knobel
Kim Stone
Adam Stolberg

City Manager Ghida S. Neukirch

#### **Department of Community Development**

Joel Fontane, AICP
Director of Community Development

Drew Awsumb, AICP
Deputy Director of Community Development
Project Review

Andy Cross, AICP Senior Planner Outreach Assistance

Jaemi Jackson, AICP
Planner II
Project Manager, Research, Text, Graphics

Joe Arcus Planning Intern Research, Text, Graphics

#### **Department of Public Works**

Ramesh Kanapareddy, P.E., CFM Director of Public Works

Emmanuel Gomez, P.E. City Engineer

Ron Milanesio, P.E. Civil Engineer

## **Table of Contents**

Executive Summary	
What is MoveHP?	1
The Importance of MoveHP	1
Existing Conditions	2
Public Outreach	
Recommendations	3
Introduction	5
Purpose of MoveHP	5
MoveHP & Equity	6
Existing Conditions Report	6
Planning Process	6
Existing Conditions	
Accomplishments	
Non-Motorized Transportation	
Pedestrian Network	13
Bike Network	13
Planned Improvements	14
Community Engagement	15
MoveHP Public Outreach	15

Proposed Bike/Ped Network	21 24 28 37 38 41 gies 41 x 42 5 49
Key Infrastructure Improvements	17
Goals & Objectives	<b>21</b>
Goal 1: Policies	21
Goal 2: Partnerships	24
Goal 3: Infrastructure	28
Goal 4: Funding	37
Goal 5: Three E's	38
Implementation	41
Implementation Strategies	41
Implementation Matrix	42
Funding Opportunities	45
Appendix	49
Complete Streets Policy DRAFT	
Existing Conditions Report	57

This Page Left Intentionally Blank

# **Executive Summary**

#### What is MoveHP?

MoveHP is a 5-year update to Bike-Walk HP 2030, Highland Park's non-motorized transportation plan. MoveHP envisions the development of a comprehensive and connected non-motorized transportation system. It proposes that the City of Highland Park plan for improvements to the City's street and transportation system that will serve all transportation users: cyclists, pedestrians, transit users and drivers, regardless of age or ability. The Plan aims to provide each user with improved, more enjoyable, and safer access to local and regional destinations.

## The Importance of MoveHP

The City has progressed as a bicycle- and pedestrian-friendly community through the implementation of Bike-Walk HP 2030 and continues this commitment through MoveHP. Updates to the plan are needed to reflect new bike infrastructure and pedestrian connections, integrate the Family Friendly Bikeways Action Plan (2016), and re-evaluate project and policy priorities. MoveHP provides the City with a plan that reflects current community needs and desires.





#### **MoveHP Goals**

- 1. Develop and adopt policies, plans and guidelines to assure that cycling and walking are a safe and integral part of City life.
- 2. Partner with government, non-profit, and local organizations agencies to incorporate bicycle and pedestrian policies in projects and facilities in the community.
- 3. Develop and maintain a continuous, interconnected cycling and pedestrian system that accommodates short and long distance trips and provides connections and access to major community destinations.
- 4. Provide funding for bicycle and pedestrian-related improvements through the capital improvement program, grants, and other funding sources.
- 5.Implement bicycle and pedestrian education, encouragement, and evaluation programs.



#### **Existing Conditions**

#### **Achievements**

Since the passage of BikeWalk HP 2030, the City of Highland Park has made significant strides in biking and walking infrastructure. New infrastructure improvements include the addition of 18 miles of shared lane markings ("sharrows"), development of the Family Friendly Bikeway route in the Highlands neighborhood, a new bike repair station, and sidewalk gaps filled on Green Bay Road and Ridge Road. These efforts enabled Highland Park to achieve Bronze-level status as a Bicycle Friendly Community by the League of American Bicyclists in 2018.

#### Existing Bike/Ped Network

This section is an abbreviated version of the MoveHP Existing Conditions Report released in July 2019. Please visit Cityhpil.com to view the full report.

Highland Park has an existing bike and pedestrian network that stretches across the City. Major features include the Robert McClory Path and Skokie Valley Path, which run north-south across much of the city and connect it with neighboring municipalities. In 2017, 18 miles of sharrows were installed on primary and secondary roads throughout the City. The majority of the City's neighborhoods have sidewalks and downtown is a walkable, pedestrian-friendly destination.

Safety is a key factor that motivates whether people choose to walk or bike to a destination. Staff analyzed police crash data involving pedestrians or cyclists, and found that there were challenging intersections in the central business district, the Briergate District, at the intersection of Lake Cook Road with Skokie Valley Road and the access ramps of US-41. Additionally, some bike routes in Highland Park – either signed or with sharrows installed in 2017 – are located on roads with speed limits (35 MPH) higher than what is considered safe for non-segregated traffic (25 MPH). While the project was implemented by the Bike Walk Advisory Group and City staff



with approval of City Council, emerging best practices indicate that additional safety measures may be necessary for certain roadway conditions.

While the City has made significant improvements to its biking and walking infrastructure, Highland Park's zoning code does not effectively promote walkability and bikeability. Highland Park does not require bicycle parking in new developments and has a difficult process for parking reductions in return for constructing bicycle parking. Furthermore, while the Highland Park Municipal Code requires sidewalks to be installed on both sides of major arterial streets and either or both sides of minor arterials, the policy is not currently enforced. Finally, the City code does not require internal walkway networks in new parking lots, which reduce the risk of conflicts. All of the above are considered best practices and required in several communities within the region.

#### Public Outreach

MoveHP outreach efforts included a public workshop, online survey, open house, and a resident-led Steering Committee. Feedback consistently stressed the need for east-west connections over/across US-41, which was considered unsafe and uncomfortable; as well as filling in sidewalk gaps, connecting the bicycle path network, and improving specific intersections across the city. Refer to the MoveHP Existing Conditions Report for a more detailed summary and analysis of public outreach.

#### Recommendations

#### **Key Themes**

Using public outreach and careful analysis, city staff formed a set of goals, objectives and recommendations to make Highland Park a more walk- and bike-friendly community. Infrastructure improvements in the plan follow three main themes:

- Sidewalk Infill: Well-connected pedestrian and bicycling networks make it easier and safer for people to walk and bike. Highland Park has numerous gaps in its sidewalk network; MoveHP recommends filling these gaps as a key improvement.
- Improved Intersections & Crossings: Police crash data shows several dangerous intersections for pedestrians and cyclists, and several intersections are hard to navigate. MoveHP recommends the redesign and improvement of intersections across the city to increase safety and comfort.
- East-West Connections: Public outreach stressed the importance of improved east-west connections, especially over US-41. Connecting the trail network is a key recommendation of MoveHP



A volunteer counts pedestrians downtown during the bi-annual Bike/Ped Count in fall 2019

#### Implementation

Highland Park will need to utilize five strategies to successfully implement MoveHP. This includes: using MoveHP regularly, using MoveHP as a guidebook for the Bike Walk Advisory Group (BWAG) and Transportation Advisory Group (TAG), continuing to review the Capital Improvement Plan (CIP), identifying and applying for funding, and updating MoveHP on a regular basis. MoveHP should be consulted often by elected officials, planners, engineers, and advocates.

Frequently utilizing MoveHP, and regular evaluation and updating of the Plan, will ensure its implementation is successful and adapts to new challenges. Each recommendation presented in the Plan is scored by priority and cost in order to help staff and elected officials plan projects over the next 5 to 10 years. Finally, MoveHP includes a list of funding opportunities at local, state, and federal levels – as well as the non-profit sector – in order to guide staff in finding the grants and loans projects require.

# Introduction

MoveHP is the City of Highland Park's non-motorized transportation plan. It is an update to the 2012 Bike-Walk HP 2030 Plan and proposes that the City of Highland Park plan for improvements to the City's street and transportation system that will serve all transportation users: cyclists, pedestrians, transit users and drivers, regardless of age or ability. The Plan aims to provide each user with improved, more enjoyable, and safer access to local and regional destinations.

#### Purpose of MoveHP

In 2012, the City of Highland Park adopted Bike-Walk HP 2030, the City's comprehensive bicycle and pedestrian plan. In the seven years since the adoption of Bike-WalkHP 2030, the City has made significant strides to improve its non-motorized transportation infrastructure. The City completed multiple pedestrian and cycling-focused projects, including adding 18 miles of shared-used lanes; constructing 2.5 miles of sidewalk; and adding or improving connections between shared-use trails. In 2018, the City was awarded a Bronze status as a Bicycle Friendly Community by the American League of Bicyclists, one of only 19 Bicycle Friendly Communities in the state.

Updates to BikeWalkHP 2030 are needed to reflect new bike infrastructure and pedestrian connections, integrate the Family Friendly Bikeways Action Plan (2016), and re-evaluate project priorities. The updated plan, known as MoveHP, provides the City with a plan that represents the community's current needs and desires for biking, walking, transit, and other forms of active transportation. Just as Bike-Walk HP 2030 served to replace the Greenways Plan, MoveHP will serve as the City's comprehensive non-motorized and active transportation plan

#### **MoveHP Goals**

- 1. Develop and adopt policies, plans and guidelines to ensure that cycling and walking are a safe and integral part of City life.
- 2. Partner with government, non-profit, and local organizations agencies to incorporate bicycle and pedestrian policies in projects and facilities in the community.
- 3. Develop and maintain a continuous, interconnected cycling and pedestrian system that accommodates short and long distance trips and provides connections and access to major community destinations.
- 4. Provide funding for bicycle and pedestrian-related improvements through the capital improvement program, grants, and other funding sources.
- 5. Implement bicycle and pedestrian education, encouragement, and evaluation programs.



#### Mission

MoveHP envisions the development of a comprehensive and connected non-motorized transportation system. Much of the mission of Bike-Walk HP 2030 carries forward with this plan:

To develop a community-wide system of facilities that will provide opportunities for safe active transportation, recreation, and fitness activities; connect neighborhoods, parks, schools and business areas with facilities to provide an enjoyable alternate form of transportation; educate the community about the opportunities for, and benefits of, walking, running and bicycling; and encourage residents to participate in these activities.

#### MoveHP & Equity

Promoting a safe non-motorized transportation network isn't just a healthy, sustainable thing to do, it is an equitable policy. Studies have shown that people of color have the highest rates of walking and bicycling rates are higher in communities of color; however, it is also people of color who are disproportionately affected by traffic violence. This plan recommends a number of safe, and effective transportation infrastructure improvements and educational strategies to improve the lives and health outcomes of all members of the community, including its most vulnerable.

# Existing Conditions Report

In July 2019, staff drafted an Existing Conditions Report for MoveHP. The Existing Conditions Report provides a snapshot of the existing bicycle and pedestrian infrastructure and policies in Highland Park. It also outlines and celebrates what the City has accomplished since the adoption of Bike-Walk HP 2030. The Existing Conditions Report provides the foundation to reevaluate recommendations from Bike-Walk HP 2030 and introduce new recommendations that align with current trends and best practices.

#### Planning Process

MoveHP followed a 10-step plan from kick-off to adoption:

Step 1: Project Kick-Off

Step 2: Public Workshop

Step 3: Existing Conditions Analysis

Step 4: Steering Committee Meeting

Step 5: Presentation to the City Manager

Step 6: Draft Plan

Step 7: Steering Committee Meeting

Step 8: Revise Plan

Step 9: Open House

Step 10: Final Plan & Approval Process

This process was designed to thoroughly evaluate Bike-Walk HP 2030, garner feedback, and research and apply best practices.

#### Public Outreach

Because MoveHP is an update of an existing document, outreach opportunities were limited; however, the process included several opportunities for public input. Outreach opportunities included a community workshop, online survey, and open house. In addition, staff received input from the Plan and Design Commission and Transportation Advisory Group.

#### Steering Committee

Throughout the process, City staff regularly solicited feedback from the Steering Committee, and hosted four meetings of the Committee. The Steering Committee is comprised of community stakeholders including the Park District of Highland Park, residents, bike-enthusiasts, and every-day walkers. The committee worked closely with staff to serve as a sounding board and ensure the plan met the needs of the Highland Park community.

# **Existing Conditions**

Highland Park has an urban downtown area, rail and bus access, and regional attractions within biking and walking distances. Since the adoption of Bike-Walk HP 2030, new paths, sidewalk, and shared-use lanes have been installed throughout the city. More improvements are planned or underway in 2020 and beyond. This chapter provides an overview of Highland Park's existing non-motorized transportation policy, accessibility, and data.

#### Accomplishments

#### Bicycle Friendly Community

In 2018, the League of American Bicyclists designated the City of Highland Park a Bicycle Friendly Community at the Bronze level. The League reserves this award for select communities with impressive commitments to bicycling. A Bicycle Friendly Community welcomes bicyclists by providing safe accommodations for bicycling and encouraging people to bike for transportation and recreation. There are currently 19 recognized Bicycle Friendly Communities in Illinois including the City of Highland Park.

In addition to the Bike Friendly Community designation, Highland Park includes U.S. Bike Route 37. In 2014, the City passed a resolution to designate parts of the McClory Trail (also known as the Gren Bay Trail) as a designated national bike route. The U.S. Bike Route System (USBRS) is federally coordinated by the American Association of State Highway and Transportation Officials (AASHTO), the Federal Highway Administration (FHWA), and several non-profit organizations. The system is designed to facilitate travel on appropriate roads, paths, and highways over routes that are desirable for interstate bicyclists.



#### **Previous Plans**

#### Bike-Walk HP 2030

The City of Highland Park adopted Bike-Walk HP 2030 in 2012 as the non-motorized transportation plan for Highland Park. It is complementary to the Greenways Plan element of the City of Highland Park Master Plan; and is an evolution and update of concepts and policies already established. The plan ultimately aims to encourage more residents to walk or bike to work, school, and local destina-



### Existing Bike/Ped Network



tions. The plan recommended both programmatic improvements as well as physical improvements to the street, sidewalk, intersection and trail systems.

The planning process included a review of current pedestrian and cycling infrastructure in Highland Park and integrated multiple avenues for community input. City staff hosted two community meetings in June 2011, an online survey, and accepted written responses on the plan.

Specific proposals included the development of dedicated bicycle lanes, designation of shared roadways, signed bicycle routes and shared-use paths, as well as improved sidewalks and intersections throughout the City for cyclists and pedestrians. The plan also included recommendations to make it easier to use existing local public transportation for persons of all abilities. These improvements were to be integrated into the City's Capital Improvement Program.

#### Family Friendly Bikeways Plan

In 2016, city staff and the Bike Walk Advisory Group collaborated with the Active Transportation Alliance—a Chicago non-profit advocating improved bicycling and pedestrian transportation—to create the Family Friendly Bikeways Action Plan. The plan was based on a regional campaign goal to help build a network of streets that are comfortable for cyclists of all ages and abilities. In Highland Park, the plan focused on improving cycling routes in the Highlands neighborhood using signage and public education.

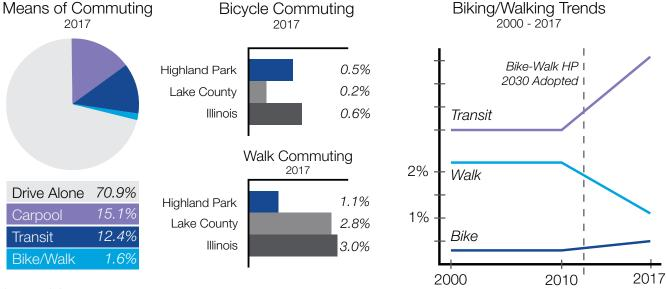
# Non-Motorized Transportation

Highland Park includes diverse land uses, a robust park system, and regional attractions, many of which are accessible by the City's existing pedestrian and bicycle infrastructure. Anchored by an urban downtown adjacent to a Metra commuter rail station, the City includes dense, multi-family housing near downtown and the Ravinia Business District, while the majority of the City is comprised of single-family residential neighborhoods.

#### Modeshare

According to the American Community Survey, the majority of Highland Park residents commuted by car in 2017, with 70.9% of workers driving alone and 15.1% of workers carpooling. Public transit was the next most popular option, with 12.4% of residents taking Metra or Pace to work. Finally, 1.1% of all daily commutes were made by walking, and 0.5% were made by bike. The percentage of Highland Park residents commuting on foot or by bike is significantly lower than Illinois or Lake County overall. Furthermore, commuting on foot has seen a 50% decline from 2010.

Internal pedestrian and bike counts at peak travel times have seen moderate declines (14% and 22%, respectively) between 2013 and 2018. These data



Source: US Census



confirm declines reported in the American Community Survey. The most popular destination for work is Chicago with 22.7% of residents traveling there; Highland Park is the second most popular destination, with 13% of residents commuting internally.

#### Bike/Pedestrian Counts

In May and September of 2013 and 2014, the City of Highland Park, in conjunction with the Bike Walk Advisory Group, performed bike and pedestrian counts to better understand the utilization of local roads and trails by alternative transportation modes. No counts were performed between 2015-2017, but the efforts were restarted in the fall of 2018. The results of the count show declines in both biking and walking. Because the declines are numerous, sharp, and averaged across four sampling periods during peak hours, it can be assumed that the general trend in Highland Park is a decrease in biking and walking during commuting hours. This correlates with declines reported in the American Community Surveys and noted in this section; however, additional analysis reveals that the City's recreational bicycle population is growing. It should be noted that this data is limited and due to the recreational nature of users in Highland Park, weather likely affected bike and pedestrian traffic on the given count days.

#### Safety

Safety is a key factor that motivates whether people choose to walk or bike to a destination. According to a 2018 national survey by People For Bikes, 50% of adults would like to ride bikes more, but are concerned about safety around motor vehicles. These perceptions are not unfounded. Between 2012-2018, 122 automobile crashes involving a cyclist or pedestrian occurred within the City, based on reports from the Highland Park Police Department. Of those crashes, 71 resulted in physical injuries. The highest concentration of crashes is in downtown Highland Park, and typically involve pedestrians rather than cyclists. The on and off-ramps on Route 41 on Lake Cook Road also have a significant concentration, especially for cyclists. The Briergate District is a notable hazardous area for pedestrians.

#### **Average Daily Count of Peak Pedestrian and Bicyclist Traffic**

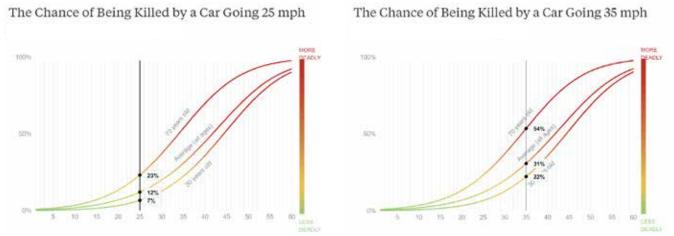
Highland Park, September 2013 and September 2018

	Pedestrian Daily Average			Bicyclist Daily Average		
Intersection	Sept. 2013	Sept. 2018	Change	Sept. 2013	Sept. 2018	Change
Clavey @ Green Bay	17.25	9.75	-43%	7	5.75	-18%
Green Bay @ Clavey	10.5	11.25	7%	11.5	11.75	2%
McClory Path @ Lincoln	65.25	66.25	2%	19.5	17	-13%
Lincoln @ McClory Path	31	7.25	-77%	11	6.25	-43%
St Johns @ Lincoln	11.75	6.75	-43%	17	23.5	38%
Lincoln @ St. Johns	3.5	9.25	164%	1.25	6.25	400%
Laurel @ Green Bay	32.5	29.75	-8%	5	5.25	5%
Green Bay @ Laurel	32	25.75	-20%	5.5	4.75	-14%
Sheridan @ Moraine	24	23.75	-1%	37.75	43.75	16%
Moraine @ Sheridan	12	7.25	-40%	2.5	0.75	-70%
Summit @ Old Trail	19	24	26%	10	5.25	-48%
Old Trail @ Summit	11.5	10.75	-7%	13	3.5	-73%
Total	270.25	231.75	-14%	141	133.75	-5%



#### Vehicle Speed Limits + Crashes Involving Bikes & Peds





Source: ProPublica, https://www.propublica.org/article/unsafe-at-many-speeds

Notably, many of the areas with a higher frequency of crashes are on roadways with high traffic volumes, such a roads like Lake Cook Road (County jurisdiction) that has approximately 33,000 cars traveling on it per day past Skokie Valley Road (2014 IDOT data). In addition to roadway volumes that may increase opportunities for car-pedestrian/cyclist collisions, a major factor in cyclist and pedestrian safety is the speed at which a vehicle travels. As speed increase, the risk of severe injury does as well. When age is factored into the equation, the risk rises as age increases.

As vehicle speeds increase, so do the risk for severe injury to a pedestrian if struck. In Highland Park, the default roadway speed limit is 25 MPH, but some roads that currently have bicycle infrastructure (sharrows) have speed limits up to 35 MPH. This includes Clavey Road, Half Day Road, and Park Avenue West. As identified by the National Association of City Transportation Officials (NACTO), designated bicycle routes without any separation on roads faster than 25 MPH can make cycling both uncomfortable and more dangerous.

Each year City evaluates crash data and makes improvements for the safety of pedestrians and bicyclists. In Downtown and the Ravinia Business District, bump outs were constructed at key locations to shorten pedestrian crossing distances, automatic pedestrian signal timings were installed high foot-traffic intersections, crosswalks are striped regularly, and signage is evaluated and added along with other needed improvements.

#### 1 Tefft, B.C. (2011). Impact Speed and a Pedestrian's Risk of Severe Injury or Death. AAA Foundation for Traffic Safety.

#### Zoning & Ordinances

The City's Municipal Code, including the Zoning Code, provide policies that can shape the walkability and bikeability of the community. A current policy in place is an incentive to decrease vehicle parking and encourage additional bicycle parking. The City of Highland Park offers an automobile parking reduction at a ratio of ten (10) long-term bicycle parking spots for one (1) automobile spot reduced; however, this reduction has stringent requirements that may make the bicycle parking reduction a less attractive option for developers. The City Code does not include required bicycle parking as part of new developments, which does not align with best practices and regional trends. Chicago-area suburbs with a bicycle parking ordinance generally require design and location standards for required bicycle parking.

Currently, the Highland Park Municipal Code requires sidewalks to be installed "on both sides of major arterial streets" (Section 93.040(A)(1)). The code also requires that sidewalks shall be installed on both or at least one side of minor arterial streets based on zoning district. However, because the City is mostly built-out, this code requirement for new streets is rarely used. Instead, the City of Highland Park Department of Public Works follows Local Streets New Sidewalk Installation Guideline, which requires 51% of property owners consent for new sidewalk on a residential street. The Guideline, effective October 2020, updates a 2016 policy that required 75% owner consent. By lowering the threshold for affected property owner support, the City may be able to construct additional sidewalks and connections within residential neighborhoods.





New sidewalk construction in Spring 2019 on Ridge Road, between Lake Cook Road and Lawrence Lane fills a critical gap in the sidewalk network.

The City Code does not require internal walkway networks in new parking lots. Internal walkways, usually separated from vehicular parking and traffic by landscaping, promote pedestrian safety and reduce the risk of injury. Both Chicago and Portland, OR, require internal walkways for large-scale parking lots. Oak Park, IL, requires internal walkways in all parking lots.

#### Pedestrian Network

Since 2012, the City of Highland Park has added 2.5 miles of sidewalk and improved wayfinding signage within the city. Major improvements include building sidewalks on Lake Cook Road, filling in sidewalk gaps on Green Bay Road and Sheridan Road, and improving the Robert McClory Path near Highland Park High School. However, several gaps in the pedestrian network remain, ranging from half-a-block to half-a-mile.

Sidewalks and paths are typically constructed at the discretion of City Council and Public Works. However, as mentioned previously, residents may request a new sidewalk under the Local Streets New Sidewalk Installation Guideline. The 51% owner consent threshold will enable additional sidewalks to be constructed in residential areas.

Pedestrian infrastructure downtown was improved by re-marking intersections, installing signs in downtown Highland Park in 2016, and removing "beg buttons" for pedestrian signaling. Wayfinding signs throughout the city were installed in conjunction with the 2017 Sharrows Project. To improve connectivity for both pedestrians and cyclists, the City constructed a "cut-through" at Greenwood Avenue and North Avenue providing a pedestrian-only connection between the two streets.

#### Bike Network

A significant amount of work on Highland Park's bicycle network was completed since the adoption of Bike-Walk HP 2030. Most importantly, Public Works installed 18 miles of shared-lane markings (sharrows) in 2017, utilizing funding from the Illinois Department of Transportation and a City Council apportionment; an investment totaling \$429,000. These sharrows run on many of the most-traveled streets in Highland Park, as well as connector streets within neighborhoods. The Sharrows Project also included improved wayfinding signage, helping both residents and visitors find their way around town more easily.

According to the National Association of City Transportation Officials (NACTO) guide "Designing for All Ages & Abilities: Contextual Guidance



for High-Comfort Bicycle Facilities," bike boulevards and sharrows should be reserved for roadways with a speed limit of 25 mph and less than 1,500 vehicles per day. Beyond 25 mph or on higher volume roadways, shared lanes are less comfortable and more dangerous for cyclists of all ages and abilities. Most sharrows in Highland Park are on residential streets with slow-moving traffic; however, sharrows are present on Half Day Road, Clavey Road, and Sheridan Road, where the speed limits are between 30 and 35 MPH.

The City's bike network also includes bike racks and other facilities. In spring 2018, the City installed a bicycle repair station along the Robert McClory Trail near the Ravinia Metra station. This was funded through a 2017 ComEd Green Region Grant. In addition, the City has 103 bike racks on both commercial and public properties, with most of these concentrated downtown and in parks. While several bike rack types exist, U-racks, and bollard racks are the most preferable because they allow both the front wheel and frame to be secured by a single U-shaped lock (See Bike Parking Guide on Page 22). Nevertheless, the City includes a myriad of bike rack styles ranging from wave designs to wheel wells, which are not the most effective designs for bike security.

#### Shared Use/Trail Improvements

At the end of 2018, the City installed a key connection on the Trail Way path that links Sleepy Hollow Park to Danny Cunniff Park and the Centennial Ice Arena. Previously, the trail from Sleepy Hollow Park north towards Danny Cunniff Park required users to cross a parking area, but the new 0.035-mile extension now provides a safe and continuous path. The city also completed a side path along Walker Avenue from St. Johns Avenue to Oak Street, connecting residential areas with the footpath along the lakeshore in Fort Sheridan. Highland Park currently has 9.5 miles of off-street shared use paths, including 7 miles of paved and 2.5 miles unpaved paths.



#### Planned Improvements

The Capital Improvement Program includes several bike/ped projects based on recommendations from Bike-Walk HP 2030. For example, the Public Works Department is planning to replace the pedestrian bridge over US-41 within the next ten years and is working with the Illinois Department of Transportation (IDOT) to identify funding and plan the project. This project will significantly help improve east-west connections within Highland Park. Other projects planned include:

- Constructing a sidepath on Clavey Road;
- Constructing a sidewalk on Ridge Road;
- Constructing sidewalks on Sheridan Road, and improving existing segments; and
- Additional Pedestrian Improvements.



#### Community Engagement

### Highland Park Bike Walk Advisory Group

The City formed the Bike Walk Advisory Group (BWAG) as part of the Bike-Walk 2030 implementation process. BWAG is affiliated with the City's Transportation Advisory Group (formerly the Transportation Commission). Since the adoption of Bike-Walk 2030, BWAG has served as an advocate for bike and pedestrian policies and infrastructure implementation. All BWAG activities are designed to support a thriving, healthy, safe, and sustainable community in Highland Park and the group continues to meet and provide input and support for non-motorized transportation.

#### **Events**

Events provide fun and safe opportunities for residents to enjoy riding a bike in the City and learn about bike safety. Since the adoption of Bike-Walk 2030, the City has hosted numerous bike/walk events to encourage residents to use non-motorized forms of transportation, including an annual Fourth of July Children's Bike Parade, a Bike Fair in 2018, and a Walk and Bike to School Day in 2017.

## MoveHP Public Outreach

In order to gather public input on current bike/walk use and the plan, the Planning Division hosted a public workshop, an open house, an online survey, and formed a Steering Committee.

The MoveHP outreach process also included opportunities for public input through various presentations to City Council, the Plan and Design Commission, and the Transportation Advisory Group.

#### Public Workshop

On the evening of April 9, 2019, nearly two dozen residents attended an open house workshop for MoveHP. Participants provided input through a group mapping exercise, individual worksheets, and talking with staff about their concerns and aspirations for pedestrian and bicycle infrastructure in Highland Park.

The public workshop revealed that residents desire improved east-west connections in Highland Park, especially on Clavey Road, Deerfield Road, and over US-41/Skokie Highway. Attendees felt scared crossing difficult intersections such as Half Day Road and Skokie Highway. The negative perception, danger and difficulty of crossing these roadways may deter Highland Park residents from more pedestrian and cycling trips. Attendees also noted a desire for improvements in the Ravinia neigh-



borhood along Roger Williams Avenue, and from Roger Williams Avenue to Rosewood Beach. Other common themes included improving the access to and from off-street paths (such as the Robert McClory Trail and Skokie Valley Bike Path), as well as improved connections to train stations.

#### Open House Presentation

The City and the League of Women Voters of Highland Park/ Highwood co-sponsored an open house and panel event on October 23, 2019. The event included a presentation and Q & A on MoveHP by Councilwoman Kim Stone; Deputy Director of Community Development Drew Awsumb; and Public Works Director Ramesh Kanapareddy. Questions and feedback from the event were used to further refine the plan document.

#### Online Survey

City staff hosted an online survey on Google Forms from mid-March to May 1st, 2019. The survey was advertised on the city's website and on promotional materials around the city. Nineteen respondents participated in the survey. The questions focused on the respondents' reasons and frequency for walking and cycling, major reasons that prevent them from

doing so more often, and areas of Highland Park in which they would want to see pedestrian or cycling infrastructure improvements.

The online survey focused on reasons for and barriers to biking and walking in Highland Park. The most common reason for residents to walk was exercise, followed by errands and shopping. The most common reason for cycling was also exercise. These findings suggest both cycling and walking are highly recreational in Highland Park, but residents do walk or cycle for errands. Several respondents listed the "No sidewalks/bike lanes" as a major reason they do not walk or cycle more frequently. The most prioritized project by residents was to have safer crossings over US-41.

#### Steering Committee

The Steering Committee agreed with many of the major findings in the Existing Conditions Report. Significant improvements recommended by the Committee included: installing a bike corral in downtown; installing a bike lane on Green Bay Road; and improving the intersection at Vine and Green Bay Road for pedestrians and cyclists.

The MoveHP planning process utilized public input, staff analysis, and research



# Proposed Bike/Ped Network

on best practices to create a set of recommendations to improve Highland Park's bike-ability and walkability. Key infrastructure improvements include: filling in sidewalk gaps, improving hard-to-navigate intersections, and enhancing east-west connections within Highland Park's bike and pedestrian network. These are general themes that guide MoveHP's proposed improvements and which multiple objectives and recommendations serve to accomplish.

#### Key Infrastructure Improvements

#### Sidewalk Infill

The U.S. Department of Transportation notes that "a well-connected transportation network reduces the distances traveled to reach destinations, increases the options for routes of travel, and can facilitate walking and bicycling." Several gaps in the pedestrian network remain, ranging from half-a-block to half-a-mile. Noteworthy gaps include:

- Ridge Road between Berkeley Road and Midland Avenue
- Lake Cook Road between Ridge Road and Red Oak Lane
- Sheridan Road between Dean Avenue and Roger Williams Avenue

Filling in these gaps opens new routes for pedestrians, especially those who may not be comfortable walking in the roadway, such as the disabled, elderly, children and expectant mothers. Priority infill areas should include connections to schools, parks, and religious institutions. In addition to sidewalks, sidepaths (which are wider than sidewalks and mix bicycle and pedestrian traffic), are another viable option to increase pedestrian connectivity.

### Improved Intersections and Crossings

The Federal Highway Administration remarks that "more than one in five pedestrian deaths is the result of a collision with a vehicle at an intersection" Furthermore, the same report notes that "the older population is overrepresented relative to intersection fatalities by a factor of more than 2 to 1." Pedestrian and cyclist-friendly intersections are crucial to a viable bike-walk street network and the success of MoveHP.

<sup>2</sup> https://www.transportation.gov/mission/health/promoting-connectivity

 $<sup>3 \</sup>quad https://safety.fhwa.dot.gov/intersection/other\_topics/fhwasa10005/docs/brief\_9.pdf$ 



Currently, several intersections in Highland Park are challenging for pedestrians to cross and present opportunities to improve overall safety. These include, amongst others:

- US-41 and Half Day Road
- US-41 and Park Avenue West
- Deerfield Road and Southland Avenue
- Green Bay Road, Vine Avenue, and First Avenue
- Central Avenue and McGovern Street
- Clavey Road and Hillside Drive / Hastings Avenue

The Public Works Department and Planning Division will require innovative solutions to these intersections. While some intersections may require total redesign and reconstruction, some solutions are relatively easy and cost-effective to implement.

One such solution are bike boxes, which is a "designated area at the head of a traffic lane at a signalized intersection that provides bicyclists with a safe and visible way to get ahead of queuing traffic during the red signal phase." Bike boxes increase the visibility of cyclists, allowing them to turn before motorized vehicles and preventing vehicles from blocking the crosswalk. Bike boxes may be useful at an intersection such as Green Bay Road, Vine Avenue, and First Avenue, which would allow students going to and from Highland Park High School to safely cross the intersection on their bicycles.

Another cost-effective solution for pedestrian connectivity are pedestrian safety islands. These are protected areas in the median of 2-4 lane roads that give pedestrians a space to rest and wait for a break

in traffic. They function to reduce the time pedestrians spend in traffic lanes at an intersection. NACTO recommends that pedestrian islands be designed 8-10 feet wide, with a minimum of 6 feet. They may be used to beautify the streetscape using plantings or street trees; however, these need to be maintained to ensure visibility. A pedestrian safety island is recommended for a non-signalized pedestrian crossing at Central Avenue and McGovern Street.

#### East-West Connections

Comments from the public workshop, online survey and Steering Committee all stressed the importance of improved east-west connections within Highland Park. The city currently has two long-distance bike trails running north-south, but no effective bike or pedestrian connection between them. A major hindrance is US-41, which has large, unsafe, and uncomfortable at-grade crossings at Half Day Road and Park Avenue West; the overpass crossings at Clavey Road and Lake Cook Road are both hampered by the on- and off-ramps to the highway, while the pedestrian bridge at off Fredrickson Place is in need of replacement. Furthermore, sections of these major east-west thoroughfares in Highland Park lack pedestrian infrastructure. And while sharedlane markings (sharrows) were installed in 2017, the 35 MPH speed limit of these roads exceeds some industry recommendations. Improved eastwest connections are important at both a local and regional scale and are a major priority for MoveHP. MoveHP looks forward over the next 5 years and envisions a robust, non-motorized and active trans-

<sup>4</sup> https://nacto.org/publication/urban-bikeway-design-guide/intersection-treatments/bike-boxes/

### Proposed Pedestrian Infrastructure



### Proposed Bicycle Infrastructure



# Goals & Objectives

portation network. The Plan's goals and objectives outline how the City can achieve its desired outcomes, and form the framework for future projects and actions.

Goals – are the end situation toward which planning efforts should be directed. They are broad and long-range, and set a bar for which progress can be evaluated over time.

Objectives – are more specific actions that should be undertaken by the City to advance goals. They provide more specific and measurable steps for planning action.

#### Goal 1: Policies

Develop and adopt policies, plans and guidelines to assure that cycling and walking are a safe and integral part of City life.

## Objective 1: Consider adopting a Complete Streets Policy as a distinct, separate resolution and general policy guide.

Bike-Walk HP 2030 included a proposal for a Complete Streets Policy. While the plan itself was adopted, the Complete Streets Policy was not adopted as a distinct policy. The City should assess the model Complete Street Policy provided by the Active Transportation Alliance (the regional non-profit advocacy organization that works to improve conditions for bicycling, walking and transit), make any revisions as necessary, and actively consider adopting it as an official policy by resolution. (See Appendix)



#### **Bike Parking Guide**

Bike rack design should allow both the bicycle frame and the wheels to be locked with the bicycle in an upright position using a standard U-lock. The APBP provides guides for preferred bike rack types, sizes, and locations.

#### **Preferred Designs**



A-Rack proposed in the Downtown Streetscape Conceptual Design Plan



Modified U-Rack proposed in the Ravinia Business District Streetscape & Lighting Plan

#### Designs to be avoided



Wave



Grid



Wheel well

# Objective 2: Amend the Highland Park Municipal Code to promote and enhance biking and walking and align with best practices.

The City's Municipal Code, including the Zoning Code, provide policies that can shape the walkability and bikeability of the community. To increase accessibility and promote both walking and biking, there are several areas of the code that should be amended.

## Objective 2.1: Amend the Zoning Code to require bike parking as part of new commercial and multi-family developments

The City Code does not include required bicycle parking as part of new developments, which does not align with best practices and regional trends. Cities and Chicago-area suburbs with a bicycle parking ordinance generally require design and location standards for required bicycle parking. Bicycle parking is typically required for multi-family residential, commercial, institutional, and educational land uses, while also making a distinction between short- and long-term bicycle parking with different design and location standards applying to each. Similar to required on-site vehicle parking spaces, the City should amend the code to require bike parking as part of new commercial and multi-family developments. These regulations should also include specifications for bike rack types, sizes, and location, using the Association of Pedestrian and Bicycle Professionals (APBP) Guidelines.

### Objective 2.2: Amend the Zoning Code to simplify the requirements to receive parking reductions by providing bicycle parking.

As an incentive to decrease vehicle parking and encourage additional bicycle parking, the City of Highland Park offers an automobile parking reduction at a ratio of ten (10) long-term bicycle parking spots for one (1) automobile spot (City of Highland Park Zoning Code Section 150.804(C) (4)(f). However, this reduction is only offered after meeting rigorous requirements, perhaps yielding an incentive that is not as effective as other alternatives. The City could amend Article 8 of the zoning code to simplify the requirements to receive parking reductions by providing on-site bicycle parking.

#### Objective 2.3: Amend the Zoning Code to require internal parking lot pedestrian paths.

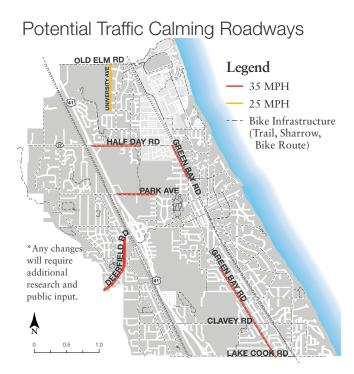
Internal walkways, usually separated from vehicular parking and traffic by landscaping, physical barriers, or otherwise distinguished from the parking area, promote pedestrian safety and reduce the risk of injury. They are also important links between the sidewalk network and storefronts, which otherwise are difficult to find or dangerous to access in large parking lots. Internal walkways make parking lots safer and more pleasant for pedestrians and drivers alike. The City should amend the Zoning Code to require internal walkways in new parking lots, regardless of size. Requirements should also consider the use of landscaping and placement of walkways to ensure they provide the most direct routes for pedestrians to store entrances.

# Objective 2.4: Amend the Zoning Code to require new commercial, multi-family, and planned developments to provide connections to adjacent existing and/or planned trails.

The City is home to several miles of established trails and MoveHP envisions several more miles of trails. As new developments are constructed, they should provide connections to both existing and planned trails where possible, increasing overall network connectivity and access. To do so, the City should amend the Zoning Code to require new commercial, multi-family developments, and Planned Developments provide connections to adjacent existing and/or planned trails.

#### Objective 2.5: Amend the Municipal Code to align with Illinois State statutes.

The State of Illinois passed several bills in the past six years that seek to better regulate roadways and improve safety for non-motorized transportation. These laws should align with local regulations as noted in Chapter 75 of the Municipal Code. For example, the City requires a front headlight as well as rear reflector on all bikes; however, Illinois HB1784 (2017) permits use of a rear light in addition to or instead of a reflector. The City should align its municipal code with current Illinois statutes.



# Objective 3: Evaluate opportunities to increase safety using traffic-calming measures and additional non-motorized transportation infrastructure.

As vehicle speeds increase, so does the risk for severe injury to pedestrians and cyclists if struck. In Highland Park, some roads with bicycle infrastructure (sharrows and bike routes) have speeds of up to 35 MPH. These roads include Lake Cook Road, Clavey Road, Deerfield Road, Half Day Road, and sections of Green Bay Road. The City should evaluate and consider opportunities on these roadways for traffic-calming measures and bike/ped infrastructure to increase safety. Potential improvements to evaluate may include:

- Signal coordination
- Travel lane width reduction
- Permanent speed feedback signs
- On-street parking
- Pedestrian refuge islands and bump outs
- Protected bike lanes
- Roundabouts
- Speed tables



# Objective 4: Regularly review the City's Local Streets New Sidewalk Installation Guideline and revise as appropriate to increase the number of sidewalks in residential neighborhoods.

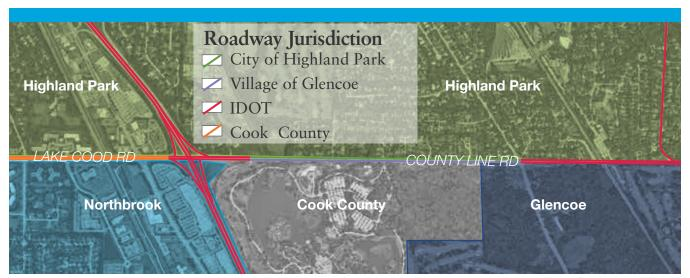
When new sidewalks are proposed, the City follows the Local Streets New Sidewalk Installation Guideline. This guideline, effective since October 2020 (Resolution No. R114-2020), outlines the requirements for the installation of new sidewalks on local, neighborhood streets. The Guideline updates a previous 2016 policy, and will continue to serve as an effective tool to construct new sidewalks throughout the City's neighborhoods. The Guideline require owners of 51% of the affected lots to support new sidewalk construction on their block. As the Local Streets New Sidewalk Installation Guideline gets utilized by residents, the City should regularly review the Guideline and evaluate its efficacy.

#### Goal 2: Partnerships

Partner with government, nonprofits, and local organizations agencies to incorporate bicycle and pedestrian policies in projects and facilities in the community.

# Objective 1: Continue to work with the Park District of Highland Park to improve pedestrian and bike connections to local parks and recreational facilities.

The Park District of Highland Park has been engaged with the 10-Minute Walk Campaign of the National Recreation and Parks Association, and is working to expand biking and walking opportunities to its facilities. In addition, public outreach revealed that many residents walk and bike for recreation, rather than commuting. As such, an emphasis should be placed on increasing non-motorized access to the City's recreational amenities. Highland Park should work with the Park District to safely and efficiently connect residents to local parks through walking and biking paths.



Lake Cook/County Line Road is comprised of multiple jurisdictions

### Objective 2: Work with the Village of Northbrook to extend the Lake Cook Road trail to the Skokie Valley Trail.

Currently, there is a 1-mile gap on the Skokie Valley Trail from Lake Cook Road to Dundee Road along the ComEd right-of-way within the Village of Northbrook. The 2018 Northbrook Master Bicycle and Pedestrian Plan recommends constructing a bridge across Lake Cook Road. Working with and supporting the Village of Northbrook in completing this missing connection will improve both the regional and local non-motorized transportation network, and bolster connectivity with attractions such as the Chicago Botanic Gardens, Northbrook Court, and the greater North Shore area.

# Objective 3: Work with the City of Highwood, the City of Lake Forest, and the Town of Fort Sheridan HOA to increase connectivity and access to trails in northern Highland Park.

The Robert McClory Trail follows Sheridan Road through Highwood to connect northern Highland Park to the Openlands Lakeshore Preserve and the Town of Fort Sheridan. Nevertheless, cyclists generally cut through part of Highwood and the Town

of Fort Sheridan to reach the Preserve. The City should work with the City of Highwood and Town of Fort Sheridan Homeowners Association (HOA) to increase signage and consider use of sharrows to create a connected route through Highwood to the Openlands Lakeshore Preserve.

#### Objective 4: Work with the Village of Northbrook, the Illinois Department of Transportation, Cook County, and Lake County to improve bicycle and pedestrian access along and across Lake Cook Road.

There are no designated, safe, and effective pedestrian crossings at the intersection of Lake Cook Road and Skokie Valley Road, or at US-41's access ramps onto Lake Cook Road. Analysis of police crash data showed that these areas are hot spots for crashes involving pedestrians and cyclists. In addition, safe connections are needed to connect Highland Park to Northbrook Courts, a significant local and regional destination. Because these intersections are multi-jurisdictional, Highland Park should work with the Village of Northbrook, IDOT, Cook County, and Lake County to make them safer and convenient for pedestrians and cyclists.




# Objective 5: Work with the Illinois Department of Transportation to provide safe and efficient non-motorized access across US 41.

One of MoveHP's key infrastructure improvements is to improve east-west connections within Highland Park. Crossing US-41 and its on- and off-ramps at Lake Cook Road, Clavey Road, Deerfield Road, Park Avenue West, Half Day Road, and Old Elm Road are neither safe, convenient, nor comfortable for pedestrians and cyclists. Due to IDOT's authority over US-41 and the complex nature of these intersections, cooperation and planning between both parties is necessary to improve the non-motorized access across these intersections.

# Objective 6: Continue to utilize BWAG and TAG as valuable stakeholder groups for feedback on non-motorized transportation infrastructure improvements.

The Bike-Walk Advisory Group (BWAG) was formed through the Bike-Walk HP 2030 planning process to provide the City with input and guidance for biking and walking. The BWAG is now an independent group of volunteers committed to citywide bike and pedestrian improvements. They have successfully led many of Highland Park's recent programming and events. The Transportation Advisory Group (TAG), formerly the Transportation Commission, provides input regarding general transportation, traffic, and parking issues. Continued dialogue with BWAG and TAG will generate new feedback as challenges arise. In addition, BWAG and TAG serve as valuable advocates, advisors and volunteers to further the implementation of MoveHP.





# Objective 7: Work with adjacent municipalities and regional transit agencies to promote and implement improved local and regional transit mobility and connections.

Metra and Pace serve a critical role to move people around Highland Park and the region, and transit is complementary to walking and biking. Promoting improved pedestrian and cycling connections to and from stations can promote ridership and reduce traffic within the community. Coordinating with Metra, Pace, Highwood, and other adjacent municipalities can improve these local and regional connections as Highland Park further develops its non-motorized network. Improvements and opportunities for joint projects may include:

- Providing secure and improved protected bicycle storage at Metra Rail Stations.
- Providing hard-surface and protected bus shelters along Highland Park bus routes.
- Seeking opportunities to expand the service areas and hours of operation of the Senior Connector for persons 50 years or older, and exploring options to develop it as a Highland Park Connector that could be used by persons of any age.

# Objective 8: Engage stakeholder groups such as the local school districts and places of worship to find opportunities to improve non-motorized transportation connections.

North Shore School District 112 and Township High School District 113 provide opportunities for partnership and collaboration to increase non-motorized transportation safety. In previous years, BWAG has worked with District 112 to coordinate Bike to School Day. Local places of worship serve as additional stakeholder groups that should be engaged to improve biking and walking infrastructure. The City should reach out to these organizations to better understand needs and evaluate opportunities for collaboration. Results from these interactions should be used to develop partnership opportunities on projects that will encourage walking and cycling to school as well as inform project priorities within the Capital Improvement Plan.



#### **Bicycle Infrastructure**



#### **Sharrow/Shared Use Marking**

Roadway markings used to indicated where the traffic lane is shared by bicycles and motor vehicles. Shared roadways are defined by wider pavement widths and lower traffic volumes and speeds.



#### **Conventional Bicycle Lane**

A portion of the roadway that has been designated by striping, signage, and pavement markings for the preferential or exclusive use of bicyclists.



**Trail/Shared Use Path** 

A continuous corridor for non-motorized transportation modes free of motorists and obstacles.



Sidepath/Trail

A shared use path adjacent to a roadway.

#### Goal 3: Infrastructure

Develop and maintain a continuous, interconnected cycling and pedestrian system that accommodates short- and long-distance trips and provides connections and access to major community destinations.

Objective 1: Establish pedestrian priority routes to ensure all parks and schools have pedestrian infrastructure connections within a 10-minute walk/0.5 miles.

In 2018, the Mayor of Highland Park pledged the City's support of the 10-Minute Walk Campaign. The National Recreation and Park Association (NRPA), Trust for Public Land, and the Urban Land Institute are spearheading the nationwide campaign that aims for every person across the country to have access to a quality park. While the City's parks and schools are generally accessible by non-motorized transportation modes, access within a 10-minute or half-mile walk may be impeded by barriers such as railroad tracks, roadways, and availability of sidewalks and trails. The City should conduct an in-depth analysis to understand and identify sidewalk gaps and pedestrian barriers within a 10-minute walk of schools and parks. As these gaps are identified, they should be prioritized for infrastructure improvement.

Following a review of the half-mile/10-minute walk gaps around local parks and schools, major barriers to walking should be identified and removed for areas within 1.5 miles of local schools. Students living within 1.5 miles of a North Shore School District 112 school are not eligible to take the school bus. Focused infrastructure improvements should be directed toward creating safe walking environments for students.



Proposed sidepath on Park Avenue West

## Objective 2: Continue to clear sidewalks and paved multi-use trails as part of the City snow and ice control plan.

Clear sidewalks during and after snow events are a key element that contributes to year-round walkability of Highland Park. The City maintains approximately 130 miles of public sidewalk. For every snow event, the City plows select high-traffic sidewalk areas such as in and around train stations and schools, the Central and Ravinia Business Districts, parking garage entrances, and public facilities.

Upon accumulation of 4" or more of snow, City's authorized contractors plow all public sidewalks. The sidewalk plowing typically starts 12 to 24 hours after the start of the snowfall and could take up to 24 to 48 hours or more to complete the entire plowing operation of public sidewalks. For snow totals less than 4", public sidewalks not plowed by City are, instead, the responsibility of the abutting property or business owners. Nevertheless, even a 1" accumulation of snow can be treacherous for pedestrians. The City should engage with local businesses and residents to create a snow-plowing awareness program, to continue to encourage property owners to clear their sidewalks after snow events. In addition, the City should review its snow plowing policy to ensure specific areas are prioritized for plowing and potentially reducing the 4-inch threshold. The City should also consider enforcement actions or other assistance programs for residents and businesses that do not shovel their sidewalks.

#### Objective 3: Plan and implement safe, off-street east-west bicycle routes through the City.

The City has two regional trails that allow for safe and efficient travel for non-motorized transportation modes: the Robert McClory Bike Path and Skokie Valley Trail. In addition, there is the proposed Skokie River Greenway. While these trails provide excellent north-south connectivity, the City lacks comparable east-west connections. Existing east-west bike routes are all on-street. The improvements on Clavey Road, which include a sidepath, will aid in east-west travel, but this route serves the southern end of the City and does not connect the Robert McClory Bike Path to the Skokie Valley Trail. Additional east-west sidepaths and trails are proposed for Half Day Road and Park Avenue West.



## Objective 4: Promote transit use and local access through station area improvements and micromobility.

Access throughout Highland Park and the region is made possible in part by public transit. Pace has three fixed bus routes that serve Highland Park: Route 471, Route 472 and Route 213. Route 471 includes stops in Northbrook (Northbrook Court) and Deerfield; Route 472 serves Highland Park and Highwood; and Route 213 serves North Shore communities from Highland Park to Chicago. In addition, the Senior Connector provides free bus transportation on a fixed route to seniors and people with disabilities. Metra operates the Union Pacific North Line, which generally parallels Green Bay Road. Highland Park includes four Metra stops: Fort Sheridan, Highland Park, Ravinia, and Braeside. While not located in Highland Park, the Highwood station is used by Highland Park residents and commuters alike. Metra also runs trains that make special stops at Ravinia Festival during festival season. The City should work with Pace and Metra to promote transit use through public outreach, education, and signage.

### Objective 4.1. Focus pedestrian improvements within a half-mile radius of Metra stations and bus routes.

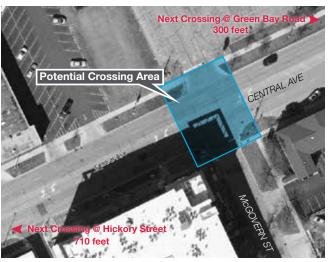
A destination is generally considered within walking distance if it is within a half-mile or a ten-minute walk. The 10-minute walkshed for Highland Park's four Metra stations is highly walkable, with the majority inclusive of sidewalk infrastructure. The City should encourage walking to local transit stations for areas within the 10-minute walkshed through education, outreach and signage. The City should consider using guerrilla wayfinding, such as the campaign started by WalkRaleigh (now known as the organization Walk [Your City], which includes temporary signage with walking times to local destinations.

### Objective 4.2. Consider micromobility as an opportunity to increase non-motorized transportation options throughout the City.

Micromobility serves as additional options for non-motorized transportation. While a recent analysis by the City of Highland Park revealed that a bike share program is not feasible in the City at this time (see sidebar), there may be opportunities for other types of shared micromobility systems such as scooter share. This non-motorized transportation option has the potential to ease traffic, getting people out of their cars. To be sure, Lime, a scooter

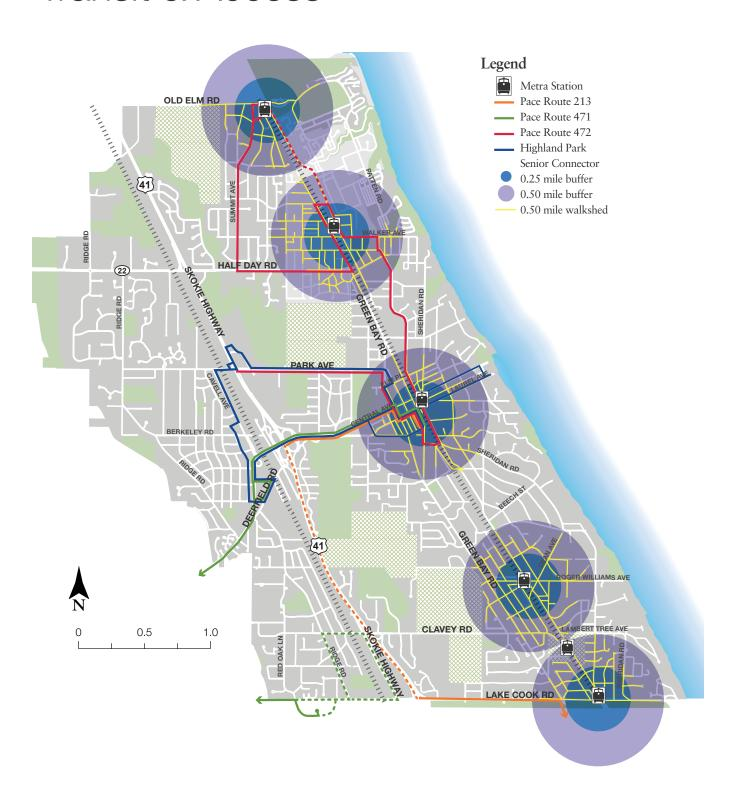


Walk {Your City} provides a guide to implement a walking campaign.



As development occurs, the City should consider opportunities for increased pedestrian connectivity, such as this intersection at Central Avenue and McGovern Street.

### Transit & Access





#### What is Micromobility?

Micromobility refers to small, fully or partially human-powered vehicles such as bikes, e-bikes, and e-scooters.1 Shared micromobility includes dockless and station-based bike share (including e-bikes) and scooter share systems. Much of the intent of micromobility is to solve the "firstmile, last-mile" (FMLM) transportation gap. The FMLM is the first or final leg of a trip using public transit. Micromobilty comes into play when those legs of the trip are too far to walk to make public transit convenient, providing an efficient and user-friendly mode to connect to transit. According to a 2018 NACTO report, "people took 36.5 million trips on station-based bike share systems and 38.5 million trips on shared e-scooters."

#### **Bike Share in Highland Park**

In spring 2017, City staff explored the possibility of implementing a bike share program within the City of Highland Park. A bike share program makes bicycles available for shared use on a short-term basis, usually for an hourly rate or membership fee. While Chicago's bike share system, Divvy, has proven successful since its launch in 2013, similar programs in the suburbs have struggled. Oak Park had a Divvy extension, then cancelled the contract due to high cost and low ridership. Similarly, Aurora's bike share program is limited to three stations downtown, and has low ridership for a city of its size.

The City reached out to Zagster, a bike sharing company in which users 18 years or older with an annual or monthly membership can check out a bike for short-term use. Zagster contracts with municipalities to set up a bike share program in return for an annual fee. In order to financially support bike share programs, municipalities typically find sponsorship funding. Staff reached out to potential sponsors and partners, but were not able to get sufficient interest to support a city-wide bike share system. Due to potential funding issues, it was determined that a bike share program was not feasible in the City of Highland Park at that time.

Shared Micromobility in the U.S.: 2018, NACTO



Divvy bike share station in Chicago. Source: Tony Weber, Flickr

share company, noted that 30% of riders report using e-scooters to replace car rides on their most recent trip.<sup>5</sup> And given the size of the Highland Park community, many short car trips could be replaced by bike or scooter. Although it is difficult to discern individual trip distances (due to various travel routes and rates of speed for riders), an analysis of Citibike in New York estimates that the average trip distance for commuters is approximately 2.8 miles.<sup>6</sup> This aligns with data released by Jump Bikes in San Francisco that said the average trip distance in January 2018 was 2.6 miles. However, in Boston, the average trip distance is 1.3 miles, and this distance remained constant with the use of e-bikes.8 The average length of a Bird trip in Santa Monica, California is 1.6 miles<sup>9</sup>. In Indianapolis, it's approximately 1 mile.<sup>10</sup>

While scooter share systems are proving to be highly utilized in a number of cities, additional research should be conducted to discern if scooter share is appropriate for Highland Park. Challenges for cities that currently have scooter share programs include safety, storage, and understanding the proper infrastructure for these devices. The City of Highland Park should conduct research into scooter share and consider whether it can be safely used as an alternate transportation form in the City.

Similarly, as e-bikes continue to gain popularity, the City should explore whether they are appropriate for use on Highland Park's multi-use trails. E-bikes are defined under 3 classes under a 2018 Illinois law (Public Act 100-0209). For example, Class 3 e-bikes are those that provide assistance up to 28 miles per hour. While appropriate for street use, this class of bike may not be suitable for multi-purpose trails.

- 5 https://www.forbes.com/sites/adeyemiajao/2019/02/01/everything-you-want-to-know-about-scooters-and-micro-mobility/#6d06f-0ce5de6
- 6 Sokoloff, Juan. "How far do people commute using Bike Sharing Systems?" May 31, 2018. Medium. https://medium.com/data-tale/how-far-do-people-travel-in-bike-sharing-systems-faf0295bc75a, accessed December 20, 2019.
- 7 Bhuiyan, Johana. Here's why owning a bike-share service makes sense for Uber." Vox. April 9, 2018. https://www.vox. com/2018/4/9/17215962/uber-jump-dockless-bike-sharing-acquisition, accessed December 20, 2019.
- 8 https://storymaps.arcgis.com/stories/f9c8e9cddc444dd7a47a678158fd3580
- 9 https://qz.com/1325064/scooters-might-actually-have-good-unit-economics/
- 10 https://www.indystar.com/story/news/2019/03/29/bird-lime-scooters-indianapolis-distance-driven-lifespan-more/3104164002/

# Objective 5: Implement bicycle and pedestrian infrastructure improvements throughout the City as part of the Capital Improvement Program and Community Development, through development and related public benefits.

The Department of Public Works routinely updates the City's Capital Improvement Plan (CIP). Since the adoption of Bike-Walk HP 2030, the CIP has included several recommendations that have since been implemented. The City should continue to consult MoveHP and integrate bike/ped infrastructure projects into the Capital Improvement Plan.

In addition to implementing projects through capital improvements, the City can work with property owners/developers to provide bike/ped infrastructure improvements through the planned development process. For development projects required to provide a public benefit through the City's zoning process, the City will use the proposed amenities presented in this MoveHP plan as a guide for appropriate public benefits. The City will also include reference to this MoveHP Plan on its Public Benefit list - a document used by the City as a guide for the development community. Infrastructure improvement recommendations are listed in Tables 1, 2, and 3.

#### **Pedestrian Infrastructure**



**High-Visibility Crosswalk** 

Crosswalks improved by using contrasting textures and materials to increase visibility to motorists. Other designs include ladder, zebra, and continental crosswalk pavements markings.



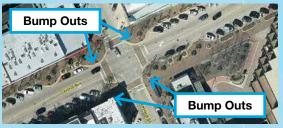
#### **Pedestrian Refuge Island**

Pedestrian Safety/Refuge Islands are located in the median or halfway across a street to give pedestrians a place to rest and wait for traffic to calm. They are best utilized in large intersections and roadways with three or more lanes of traffic.



#### **HAWK Signal**

High intensity Activated crossWalk (HAWK) is a high-visibility pedestrian-activated crosswalk signal that requires vehicles to stop to allow pedestrians to safely cross a roadway.



#### **Curb Extension/Bump Out**

A traffic calming device used to extend the sidewalk, reduce crossing distance for pedestrians, and make motorists more aware of pedestrians.



Table 1. Bike/Trail Infrastructure Improvement Recommendations<sup>†</sup>

#	Location	Project Description
A	Clavey Road from Green Bay Road to US 41	Construct a sidepath on the south side of Clavey. Estimated construction in 2021.
В	St. Johns Ave from Laurel Ave to Ravine Drive	St. Johns Train Station Bike Path Relocation.
С	Laurel Ave between Hickory Street and Green Bay Road	Bike lanes or shared lane markings as part of the Laurel Courts II planned development at 807-833 Laurel Avenue.
D	Park Avenue West from The Preserve of Highland Park to Sunset Road	Evaluate the feasibility of a sidepath on the north side of Park Ave W.
E	Trail Way from Half Day Road to North Ave	Connect Sleepy Hollow Park/Danny Cuniff Trail to the proposed trail on Half Day Road
F	County Line Road from Trumbull Woods Court to Skokie Valley Trail	Trail on south side of County Line Road/Lake Cook Road. Within Northbrook and Glencoe limits, need to coordinate and requires IDOT and Cook County DOT approval.
G	Green Bay Road (entire length of City)	On-street route including bike lanes, shared lanes and signage. Bike lanes should be considered where the road is wide enough.
Н	Pedestrian Bridge @ Old Deerfield Road & Old Skokie Road	Replace existing pedestrian bridge over US 41. Signage and appropriate street markings should lead cyclists and pedestrians to/from the bridge and the Skokie Valley Trail.
Ι	Old Elm to Danny Cunniff Park	Trail connection. Work with the Park District to Highland Park and the Old Elm Country Club to complete the planned Skokie River Trail Connection.
J	Half Day Road from Summit Ave to Skokie Valley Trail	Shared use path on the south side of Half Day Road. Needs to be coordinated with the Lake County Forest Preserve District.
K	Skokie River Woods to Highland Park Rec Center at Park Avenue West (Skokie River Greenway)	Shared-use path between Half Day Road and Park Avenue West in conjunction with the Park District of Highland Park. Modify to use Country Club and punch out through Compton Ave to Half Day Road.
L	Hidden Creek Aqua Park to Fink Park Trail (Skokie River Greenway)	Hidden Creek Aqua Park along western edge of Sunset Valley Golf Course and Bob O'Link Country Club to Edgewood Ave. right-of-way and Fink Park. Requires coordination with Park District and property owners, including country clubs.
M	Old Elm from Skokie River to Mc- Clory Bike Path	Develop a sidepath on the south side of Old Elm. Work with Lake Forest, Highwood, and Old Elm Country Club.
N	Beech Street	Build shared use path to lakefront Park District of Highland Park.
О	Ravinia Metra Station	Install a bike shelter in the vicinity of the Ravinia Metra Station as part of the 555 Roger Williams planned development.
P	McDaniels to Foley's Park	Trail connection to park on existing right-of-way.
Q	Downtown Highland Park	Evaluate the feasibility of installing induction loops for bikes at downtown intersections.
R	Robert McClory Bike Trail and Skokie Valley Trail	Update six (6) trail signs along the Robert McClory Bike Trail and Skokie Valley Trail.
S	Openlands Hamill Family Upland Trail Connectoin	Connect the north and south portions of the Hamill Family Upland Trail in the Openlands Lakeshore Preserve.
T	Clavey Road to County Line Road (Skokie River Greenway)	Evaluate the feasibility of connecting Clavey Road to County Line Road along the Skokie River through North Shore Water Reclamation District property.
U	McClory Bike Trail from the Ravinia Metra Station to Ravinia Festival	Install pedestrian lighting along the trail.
$\mathbf{V}$	Downtown Highland Park	Upgrade and strategically move existing bike racks.

<sup>†</sup>All projects listed are recommendations. Implementation requires community feedback, funding, and City Council approval.



Table 2. Pedestrian Infrastructure Improvement Recommendations<sup>†\*</sup>

#	Location	Project Description
A	Arbor Ave	Berkeley to Midland. PDHP Connection to Sherwood Park
В	Brook Road	Western to Hill
С	Cloverdale Avenue	Berkeley to Cloverdale Park
D	Crofton Avenue	Bob-O-Link to Saxony
E	First Street	Green Bay to Elm
F	Krenn Avenue	Hyacinth to Old Elm
G	University Avenue	Old Elm to Hill Street
Н	Lake Cook Road**	Ridge to western city limits. Limited right-of-way and requires Cook County Department of Transportation approval
I	Old Skokie Valley Road	Length of Old Skokie Valley Road
J	Old Trail	Western to Greenwood
K	Park Avenue West	Cavell to Skokie Valley Bike Path
L	Ridge Road	Half Day Road to Mill Trail
M	Ridge Road	Berkeley to Garland
N	Sheridan Road**	Roger Williams to Cedar/Dean
О	Park Avenue West/ Arterial	Complete sidewalk on south side from Ridge Road to Spruce Avenue
P	Old Elm between Krenn and Sheridan	Build a sidewalk on the south side of Old Elm to connect with the Fort Sheridan. Work with Lake Forest, Highwood, UP, Metra, and Lake County Forest Preserves
Q	Eastwood Ave	Berkeley Rd to Cloverdale Park
R	Cavell Ave	Richfield Ave to Mooney Park
S	Cedar Ave	St. Johns Ave to Wade St, south side. Moroney Park connection
T	Elm Place	Sheahen Court to Sunset Woods Park. Fill in sidewalk gap to connect to Sunset Woods

<sup>†</sup>All projects listed are recommendations. Implementation requires community feedback, funding, and City Council approval.

HALF DAY RD

New Half Day Road Trail

Shift Croswalk South

Use existing median to create a pedestrian refuge island

Proposed intersection improvements at US 41 and Half Day Road

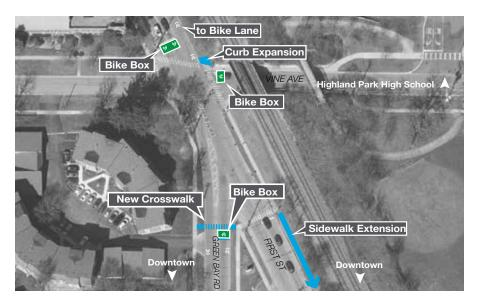
<sup>\*</sup> Sidewalk improvements listed may be considered through the Local Streets New Sidewalk Installation Guideline.

<sup>\*\*</sup>Arterial roads are not required to adhere to the Local Streets New Sidewalk Installation Guideline.



Table 3. Crossing Improvement Recommendations<sup>†\*</sup>

#	Location	Project Description
A	Half day Road and Illinois Route 41	Create a pedestrian/bike refuge island, bump out curbs, and leading pedestrian interval. Will require IDOT approval. Consider grade separation between motorists and cyclist/pedestrians if funding becomes available.
В	Park Avenue West and Illinois Route 41	Consider grade separation between motorists and cyclist/pedestrians if funding becomes available.
С	Half Day Road at Trail Way and Off-Ramp	Add pedestrian refuge island to crosswalk. Change right-turn slip lane design
D	Half Day Road at Summit Ave	Crosswalk on east side of intersection
E	Central Avenue at McGovern Street	Install a midblock crossing
F	Green Bay Road at First Street and Vine Ave	Install a new crosswalk on south Green Bay Road leg of intersection. Work with Union Pacific Rail to expand the sidewalk on the northeast corner. Consider the addition of bike boxes on Green Bay Road
G	Park Avenue West at Wolters Field	Install high-visibility crosswalk (HAWK signal, Rectangular Rapid Flash Beacon (RRFB), Ped-Activated LED in Border of Warning Sign), reducing curb radii at HPCC entrance
Н	Lake Cook Road at Red Oak Lane	Install crosswalk across Lake Cook Road at Red Oak Lane to Northbrook Court. Will require coordination with Cook County DOT, Northbrook, and Northbrook Court
I	Deerfield Road at Southland Ave	Pedestrian cut-through to Deerfield from Southland Ave, new crosswalk across Deerfield to shopping center
J	St. Johns Ave at Hazel Ave	Install high-visibility crosswalk (HAWK signal, Rectangular Rapid Flash Beacon (RRFB), Ped-Activated LED in Border of Warning Sign)
K	Winthrop Rd and Devonshire Ct	Stripe crosswalk. Devonshire Park connection
L	McDaniels and Bob-o-Link	Stripe crosswalk. Foley Pond Park connection
M	Clavey Rd at Hastings	Pedestrian refuge island in crosswalk. Kennedy Park connection
N	Ridge Rd at West Gate Ter	Stripe crosswalk. Mooney Park connection
O	Sheridan at Moraine Rd	Stripe crosswalk. Moraine Park connection
P	Arbor Ave at Northland Ave	New crosswalk (should be included as part of Arbor Ave sidewalk installation). Sherwood Park connection
Q	Arbor Ave at Berkeley	New crosswalk (should be included as part of Arbor Ave sidewalk installation). Sherwood Park connection
R	Arbor Ave at Southland	Stripe crosswalk. Sherwood Park connection



- <sup>†</sup>All projects listed are recommendations. Implementation requires community feedback, funding, and City Council approval.
- \* Sidewalk improvements listed may be considered through the Local Streets New Sidewalk Installation Guideline.

As part of street reconstruction projects, the City should evaluate opportunities for intersection improvements, such as this conceptual drawing of proposed improvements for the intersection of Green Bay Road, First Street, and Vine Avenue.

### Goal 4: Funding

Provide funding for bicycle and pedestrian-related improvements through the capital improvement program, grants, and other funding sources.

### Objective 1: Identify and apply for grant funding for bicycle and pedestrian related improvement projects.

While bicycle and pedestrian infrastructure improvements cost less per mile than new automobile infrastructure, <sup>11</sup> funding new projects will require supplementary funds other than general fund appropriations. Grant funding is appropriated by federal and state governments or nonprofits for project development and installation. In order to plan and construct many of MoveHP's infrastructure recommendations, Highland Park should be proactive in identifying and applying for grant funding. A list of potential funding sources is included in Chapter 6 – Implementation.



Seasonal bike corral in Downtown. This project utilized existing Highland Park infrastructure to create new bike parking.

## Objective 2: Establish a Sponsor-a-Rack Program that allows local businesses and organizations to fund a bike rack that includes opportunities for donation recognition.

Bicycle racks are a significant component of bike infrastructure and help to attract visitors to local businesses. The League of American Bicyclists report that bicycle customers make more trips per month and spend more per month than customers who arrive by automobile.12 A Sponsor-a-Rack program allows local businesses – especially those that want to cater to the cycling community in Highland Park - to support the installation of bike racks in the right-of-way. Such a program may include permanent bike racks in Downtown or the Ravinia Business District that comply with recommendations in the Downtown Streetscape Conceptual Plan and Ravinia Business District Streetscape Improvement Project Streetscape & Lighting Plan, respectively. Alternatively, businesses can sponsor a seasonal bike rack, such as the bike corral that was installed in front of 1791 St. Johns Ave in the summer of 2019.

### Objective 3: Ensure adequate funding is allocated for the ongoing maintenance of new bicycle and pedestrian infrastructure.

While it is important to expand and improve the City's pedestrian and cycling network, these infrastructure improvements must be maintained. Increasing the number of sidepaths, trails, and sidewalks increases maintenance costs. As additional infrastructure improvements are made, Highland Park will need to increase funding for regular maintenance. Maintenance and upkeep funding should be included every year as part of the City's budget.

<sup>11</sup> http://www.pedbikeinfo.org/cms/downloads/Counter-measure\_Costs\_Summary\_Oct2013.pdf; https://midwestepi.org/2017/05/03/what-are-road-construction-costs-per-lane-mile-in-your-state/

<sup>12</sup> https://bikeleague.org/sites/default/files/Bicycling\_and\_the\_ Economy-Econ\_Impact\_Studies\_web.pdf



### Goal 5: Three E's

Implement bicycle and pedestrian education, encouragement, and evaluation programs.

### Objective 1: Launch a public safety campaign for people of all ages and all users of the road.

Education is a tool to reduce conflict between road users. A public safety campaign educates drivers, cyclists, and pedestrians on how to negotiate difficult situations to make all users safer. Messages include the role of infrastructure such as "sharrows", the three-foot passing law, stopping for pedestrians and cyclists in crosswalks, and right-of-way law. The City should use its communication tools that include the monthly Highlander publication and social media to regularly educate residents about road safety and use the platforms to launch a public safety campaign.

### Objective 1.1: Consider using alternative signs where appropriate.

The City of Highland Park includes sharrows and "Share the Road" signs where there is insufficient right-of-way for a conventional bike lane. As the existing signs outwear their useful lives due to vandalism and general wear and tear, the City should consider using alternative sign content in addition to sharrows to better indicate the rights and responsibilities of bicyclists and motorists with respect to travel lane occupancy. Alternative signs may include "Bikes May Use the Full Lane" or "Bicycles in Lane" in addition to warning signs to improve communication and safety.



The City should evaluate use of alternative signs as existing signs outwear their useful lives.

## Objective 2: Work with Northshore School District 112 to develop School Travel Plans and Bike/Walk safety curricula for each of the schools.

Parents and guardians picking up and dropping off students increases traffic flow around Highland Park's schools, making biking and walking challenging. School travel plans direct parents with automobiles in a pre-determined, efficient manner, and can also encourage them to walk or bike with their children to school. The City should work with D112 to outline preferred travel routes and provide assistance with mapping safe walking and biking routes.

In conjunction with developing School Travel Plans, the City should work with D112 to develop curricula about biking and walking safety. This comes after the passage of Illinois HB4799: Biking and Walking Education in Schools (2018), which provides that every public school with grades between kindergarten and grade 8 shall instruct, study, and discuss "effective methods" to prevent and avoid traffic injuries while walking and bicycling. Curricula should include use of the "Dutch reach" when opening car doors.

## Objective 3: Host annual and special events aimed at increasing the number of families and individuals who bike and walk in Highland Park.

Not all Highland Park residents view cycling as a convenient, safe, or fun way of getting around the community. Community events encourage residents to consider biking and walking on a more regular basis, and to use these forms of transportation for more than just recreation. These events provide valuable information on and exposure to cycling and pedestrian safety, and the health benefits of active transportation. The City should continue to host and support events such as Bike to School Day, the 4th of July Kid's Bike Parade, Bike/ Walk Fair, and local bike tours. Additional events may include Bike to Work Week, a Bicycle Festival, and open streets events. The City should work with local schools, businesses, the Park District of Highland Park, and BWAG to support, plan, and launch these events.



Dutch Reach educational material

Credit: Nick Moore

### Objective 4: Continue semi-annual bicycle and pedestrian counts to evaluate bicycle and pedestrian use in Highland Park.

Commuting data from the US Census Bureau does not take into account the number of recreational, occasional, and casual cyclists and pedestrians in Highland Park. Accurate data aids the City in identifying key travel corridors and estimating the number of biking and walking trips made annually. Semi-annual bicycle and pedestrian counts are necessary to ensure accurate data and informed decision-making.

In May and September of 2013 and 2014, the City of Highland Park, in conjunction with the Bike Walk Advisory Group, performed bike and pedestrian counts to better understand the utilization of local roads and trails by alternative transportation modes. No counts were performed between 2015-2017, but the efforts were restarted in the fall of 2018.

The Bike/Pedestrian Count generally follows guidelines set by the National Bicycle and Pedestrian Documentation Project, which recommends performing two counts per year. It recommends counting in May and mid-September as they represent "peak period[s] for walking and bicycling, both work- and school-related." The City should continue to perform semi-annual bike/ped counts to assess non-motorized transportation trends in the community.



A volunteer counts cyclists during the bi-annual Bike/Ped Count

### Objective 5: Create and distribute an annual update that tracks the implementation progress of MoveHP.

Historically, as progress has been made to improve biking and walking infrastructure through the City, efforts to track and celebrate these improvements have been piecemeal. An annual update on biking and walking accomplishments provides valuable information to city staff, elected and appointed officials, and the public. In addition, producing succinct annual updates will make it easier for city staff to evaluate non-motorized transportation in Highland Park for subsequent update to MoveHP. The City should create an annual update to both celebrate achievements and track the implementation of MoveHP.

### Objective 6: Pursue recognition as a bicycle- and pedestrian friendly community.

Regular ranking and recognition by bike and walk advocacy groups provides a benchmark to measure policy and infrastructure efficacy.

## Objective 6.1: Continue to pursue certification as a Bicycle and Pedestrian Friendly Community through the League of American Bicyclists.

The League of American Bicyclists is one of the oldest bicycle advocacy organizations in the United States, and their mission is "to create a Bicycle Friendly America for everyone." Highland Park became certified as a bronze-level Bicycle Friendly Community in 2018, and the status is valid for four years. Continuing to pursue Bicycle Friendly Community designations demonstrates the City's accomplishments within the community, regionally, and nationally. As such, the City should reapply to the American League of Bicyclists to maintain and/or elevate its status as a Bicycle Friendly Community in 2022. This can be achieved through additional bike infrastructure, events, and pilot projects.

### Objective 6.2: Pursue designation as a Walk Friendly Community.

Walk Friendly Communities (WFC) is a national recognition program developed to encourage towns and cities across the U.S. to establish or recommit to a high priority for supporting safer walking environments. The WFC program recognizes communities that are working to improve a wide range of conditions related to walking, including safety, mobility, access, and comfort. The City should apply to be designated as a Walk Friendly Community.

# Implementation

The success of MoveHP will rely upon its implementation over the next 5-10 years. While the City will take the lead to adopt policies and make infrastructure improvements, it will require assistance from community partners and advisory groups, to ensure consistent progress. This chapter focuses on key strategies that can be implemented to turn the MoveHP plan into action.

## Implementation Strategies

#### Use MoveHP Regularly

Using MoveHP regularly will ensure that policy choices and infrastructure improvements are coherent and consistent. A goal of Bike-Walk HP 2030, MoveHP's predecessor plan, was to integrate non-motorized transit into decision-making and general works. Considering and building possible improvements in pedestrian and cycling infrastructure in every project ensures consistent incremental improvement and policy changes. The plan should not sit on a shelf, but rather should be regularly consulted for proposed developments and infrastructure improvements.

### Use MoveHP as a Guidebook for BWAG and TAG

The Bike Walk Advisory Group (BWAG) and Transportation Advisory Group (TAG) should utilize MoveHP to inform recommendations and infrastructure improvement discussions. The Existing Conditions section of MoveHP, and the full Existing Conditions Report, contain data and graphics that should be used to provide background data and the Plan should be used to guide the Advisory Groups' decision-making and recommendations to City Council.

#### Regularly Review the CIP

The Public Works and Community Development Departments should utilize MoveHP to assist in the prioritization of infrastructure improvement projects and policy changes. The Plan should be used as a tool to ensure that as roadway work is done, it integrates recommended improvements listed within the Plan. it should be noted, however, that prior to inclusion in the CIP, infrastructure projects will need to demonstrate public support. In addition, as policies in the plan are adopted, the Department of Community Development should coordinate closely with the Public Works Department on new policy implementation.



#### Identify and Apply for Funding

Many of the recommendations within MoveHP are infrastructure improvements that require significant funding. While the City budgets for some infrastructure improvements, increased implementation of projects requires outside resources. City staff should regularly search for, review, and apply for funding. City applicants can cite MoveHP as the City's official policy when applying for funding for transportation projects involving pedestrian or cycling infrastructure. A list of potential funding sources is included in this chapter.

#### Update MoveHP Regularly

The City of Highland Park is a dynamic municipality with evolving needs. MoveHP should reflect these changes through regular updates to this Plan. The City should maintain an ongoing list of potential projects and amendments to the Plan. The Plan should be reviewed and potentially updated every 5-6 years.

### Implementation Matrix

The Implementation Matrix below displays each goal with its accompanying recommendations; each recommendation includes the relevant Department or Partner Organization responsible for implementation, and a scoring of its priority and cost. The matrix organizes the recommendations in a condensed, readable format.

#### **Priority Scoring**

Priority scoring is assigned for how important a project is to the overall plan and based on input from the public outreach process. The frequency with which a recommendation appeared in the online survey and workshop, the detailed input of the Steering Committee, and the professional opinion of city staff were all weighed when assessing priority.

#### **Priority Scoring**

Priority	Scoring
Level	Description
+	Low priority, these recommendations may not have been highlighted by the Steering Committee or infrequently mentioned in public outreach.
++	Medium priority, these recommendations had moderate support from the Steering Committee or were frequently mentioned in public outreach. While not necessary, these recommendations would enhance safety or connectivity.
+++	High priority, these recommendations had strong support from the Steering Committee, near consensus from public outreach, or analysis deemed necessary for improved safety or connectivity.

#### **Cost Scoring**

Cost scoring is assigned based on the relative difficulty of accomplishing each recommendation. The professional opinion of city staff and comparison with similar projects in similar communities informed the score.

#### **Cost Scoring**

Level	Description
\$	Low cost solutions, these recommendations are primarily internal and administrative. Mostly internal policies and City Council resolutions.
Requires additional resources outside of city staff capacity. May require consultant services contract work. Small to medium grants may b necessary for planning or construction.	
\$\$\$	Major investment that requires additional resources outside of city staff capacity. Will require medium to large grants and coordination with other agencies such as IDOT to accomplish.



### Goal 1: Develop and adopt policies, plans and guidelines to assure that cycling and walking are a safe and integral part of City life.

	Department /		
Objective	Partner Organization	Priority	Cost
Objective 1: Consider adopting the Complete Streets Policy as a distinct, separate resolution and general policy guide	Community Development, Public Works	+++	\$
Objective 2: Amend the Highland Park Municipal Code to promote and enhance biking and walking and align with best practices.	Community Development	+++	\$
Objective 2.1: Amend the Zoning Code to require bike parking as part of new commercial and multi-family developments.	Community Development	+++	\$
Objective 2.2: Amend the Zoning Code to simplify the requirements to receive parking reductions by providing bicycle parking.	Community Development	++	\$
Objective 2.3: Amend the Zoning Code to require internal parking lot pedestrian paths.	Community Development	++	\$
Objective 2.4: Amend the Zoning Code to require new commercial, multi-family, and planned developments to provide connections to adjacent existing and/or planned trails.	Community Development	+++	\$
Objective 2.5: Amend the Municipal Code to align with Illinois State statutes.	Community Development	+	\$
Objective 3: Evaluate opportunities to increase safety using traffic-calming measures and additional non-motorized transportation infrastructure.	Community Development, Public Works, Police	++	\$-\$\$\$
Objective 4: Regularly review the City's Local Streets New Sidewalk Installation Guideline and revise as appropriate to increase the number of sidewalks in residential neighborhoods.	Community Development, Public Works	++	\$

### Goal 2: Partner with government, non-profit, and local organizations/agencies to incorporate bicycle and pedestrian policies in projects and facilities in the community.

Objective	Department / Partner Organization	Priority	Cost
Objective 1: Continue to work with the Park District of Highland Park to improve pedestrian and bike connections to local parks and recreational facilities.	Community Development, Park District of Highland Park	++	\$
Objective 2: Work with the Village of Northbrook to extend the Lake Cook Road trail to the Skokie Valley Trail & other neighboring municipalities.	Public Works, Village of Northbrook	+	\$\$\$
Objective 3: Work with the City of Highwood, the Village of Lake Forest, and the Town of Fort Sheridan HOA to increase connectivity and access to trails in northern Highland Park.	Public Works, Community Development, City of Highwood, the Village of Lake Forest, and the Town of Fort Sheridan HOA	++	\$\$
Objective 4: Work with the Village of Northbrook, the Illinois Department of Transportation, Cook County, and Lake County to improve bicycle and pedestrian access along and across Lake Cook Road.	Public Works, Northbrook, IDOT, Cook County, Lake County	++	\$\$
Objective 5: Work with the Illinois Department of Transportation to provide safe and efficient non-motorized access across US 41.	Public Works, IDOT	++	\$\$\$



Objective 6: Continue to utilize BWAG and TAG as valuable stakeholder groups for feedback on non-motorized transportation infrastructure improvements.	Community Development, Public Works	+++	\$
Objective 7: Work with adjacent municipalities and regional transit agencies to promote and implement improved local and regional transit mobility and connections.	Community Development, Public Works	+	\$\$
Objective 8: Engage stakeholder groups such as the local school districts and places of worship to find opportunities to improve non-motorized transportation connections.	Community Development	+	\$

### Goal 3: Develop and maintain a continuous, interconnected cycling and pedestrian system that accommodates short- and long-distance trips and provides connections and access to major community destinations.

Objective	Department / Partner Organization	Priority	Cost
Objective 1: Establish pedestrian priority routes to ensure all parks and schools have pedestrian infrastructure connections within a 10-minute walk/0.5 miles.	Community Development, Park District of Highland Park, D112	++	\$
Objective 2: Continue to clear sidewalks and paved multi-use trails as part of the City snow and ice control plan.	Public Works	+	\$\$
Objective 3: Plan and implement safe, off-street east-west bicycle routes through the City.	Community Development, Public Works	+++	\$\$\$
Objective 4: Promote transit use and local access through station area improvements and micromobility.	Community Development, Public Works, City Managers Office	+	\$\$
Objective 4.1. Focus pedestrian improvements within a half-mile radius of Metra stations and bus routes.	Community Development, Public Works	+	\$\$
Objective 4.2. Consider micromobility as an opportunity to increase non-motorized transportation options throughout the City.	Community Development, Public Works, City Managers Office	+	\$\$
Objective 5: Implement bicycle and pedestrian infrastructure improvements throughout the City as part of the Capital Improvement Program and Community Development project public benefits.	Community Development, Public Works	+++	\$\$\$

### Goal 4: Provide funding for bicycle and pedestrian-related improvements through the capital improvement program, grants, and other funding sources.

Objective	Department / Partner Organization	Priority	Cost
Objective 1: Identify and apply for grant funding for bicycle and pedestrian related improvement projects.	Community Development, Public Works, Park District of Highland Park	+++	\$
Objective 2: Establish a Sponsor-a-Rack Program that allows local businesses and organizations to fund a bike rack that includes opportunities for advertisements.	Community Development, City Managers Office, Chamber of Commerce, Ravinia Business District Association	++	\$
Objective 3: Ensure adequate funding is allocated for the ongoing maintenance of new bicycle and pedestrian infrastructure.	Public Works	+++	\$\$

### Goal 5: Implement bicycle and pedestrian education, encouragement, and evaluation programs.

	Department /		
Objective	Partner Organization	Priority	Cost
Objective 1: Launch a public safety campaign for people of all ages and all users of the road.	Community Development, City Managers Office	++	\$
Objective 1.1: Consider using alternative signs where appropriate.	Public Works	+	\$\$
Objective 2: Work with Northshore School District 112 to develop School Travel Plans and Bike/Walk safety curricula for each of the schools	Community Development	++	\$
Objective 3: Host annual and special events aimed at increasing the number of families and individuals who bike and walk in Highland Park.	Community Development, BWAG, Park District of Highland Park	+++	\$\$
Objective 4: Continue semi-annual bicycle and pedestrian counts to evaluate bicycle and pedestrian use in Highland Park.	Community Development, BWAG	++	\$
Objective 5: Create and distribute an annual update that tracks the implementation progress of MoveHP.	Community Development, Public Works	+++	\$
Objective 6: Pursue recognition as a bicycle- and pedestrian friendly community.	Community Development	+++	\$
Objective 6.1: Continue to pursue certification as a Bicycle and Pedestrian Friendly Community through the League of American Bicyclists.	Community Development	+++	\$
Objective 6.2: Pursue designation as a Walk Friendly Community.	Community Development, City Managers Office	+++	\$

### **Funding Opportunities**

Funding pedestrian and bicycle infrastructure improvements can come from local, state and federal sources. Highland Park has utilized a diverse funding model for bike-walk projects; Illinois Department of Transportation (IDOT) funding was used in the 2017 Sharrows project while local Capital Improvement Plan (CIP) funds were utilized to fill sidewalk gaps in 2018.

#### Local Funding Sources

#### **Capital Improvement Plan**

Highland Park has appropriated \$20,000 annually since 2012 towards pedestrian and cycling improvements. This funding is included in the Capital Improvement Plan (CIP), which forecasts major projects over 5 years. Additionally, the Department

of Public Works aims to incorporate pedestrian and cycling improvements into current projects where practicable. Continued appropriations into the Capital Improvement Plan will provide a gradual opportunity for bike-walk improvements in the community.

### Sales Tax for Transportation Fund (Lake County)

Lake County Division of Transportation works with other government bodies to coordinate transportation projects and complete the work efficiently with as little disruption to County residents as possible. Revenue in this fund is derived from Lake County Sales Taxes. Lake County invested \$100 million in road projects in 2018, and plans to invest \$578 million in transportation over the next six years (2019 Lake County Budget, p. 14).



#### Federal and State Funding Sources

#### **Illinois Infrastructure Bill**

Public Act 101-0029, commonly called the "Illinois Infrastructure Bill", became effective July 1, 2019, and appropriated approximately \$45 billion for infrastructure improvements in the state. These appropriations included:

- \$175 million was appropriated to the Department of Commerce and Economic Opportunity (DCEO) for "grants and loans to local governments" for all aspects of transportation project design and management;
- An additional \$309 million to the DCEO for local governments "for costs associated with infrastructure improvements" (Section 155 and 160);
- \$9.4 billion to the Illinois Department of Transportation (IDOT) for the "preliminary engineering, construction engineering and contract costs of construction" of transportation infrastructure, including highways, arterial highways, roads, and bikeways (Sections 40, 45, and 60);
- \$736.5 million to IDOT for disbursement to municipalities for transportation improvements related to economic development (Section 75).

All of the above appropriations can be used for bikeway improvements, which are explicitly allowed. Even more critically, these funding streams can be tapped for improvements to US-41 crossings and on/off ramps. Several comments during public outreach for MoveHP identified US-41 as a critical area for pedestrian and cycling improvements; redesigning these intersections could improve traffic flow and reduce congestion which are major aims of IDOT. Applications should stress that improvements to US-41 intersections benefit Highland Park residents as well as neighboring communities, Lake County, and the Chicago metropolitan area overall.

### Surface Transportation Program (Chicago Metropolitan Agency for Planning [CMAP])

This CMAP program is subdivided into regional councils, of which Highland Park is included in the Lake County Council of Mayors. The Lake County Council of Mayors has released project selection methodology; it prioritizes projects with high roadway volume/capacity ratios, estimated vehicle emission reductions, ability to garner federal funding, and the overall road condition. Categories include: air quality, arterial management, bridges, enhancement and bikepaths, local assistance maintenance, multi-modal, safety, and traffic flow. Projects benefiting bike-walk infrastructure could fit into any of these categories; for example, projects improving traffic flow at intersections along US-41 could also improve pedestrian connections and mobility. That being said, the multi-modal, bikepath, bridge, and safety projects are most promising for implementing MoveHP.

### **Transportation Alternatives Program** (CMAP)

This federally funded program is designed to support non-motorized transportation. The current round of funding will expire in 2020, and will require new federal appropriations to renew the program. Projects must have substantially completed Phase I Engineering prior to programming of funds, and the project should be included in at least one formally adopted plan by a local, regional, or state government. Projects are graded on how they further connect the regional trail network, the population and employment density in the surrounding area, and the quality of the current connection. The ideal project would connect two existing regional trails, be in a dense area with many residents and employers, and be currently impassable for walking and biking or have no bike/ped accommodation.

### Congestion Mitigation and Air Quality Improvement Program (CMAQ)

CMAQ is a federally-funded program of surface transportation improvements designed to improve air quality and mitigate congestion; it is administered regionally through CMAP and IDOT. CMAQ is aimed to improve air quality in non-attainment areas for several air quality measures, which is to be achieved through the following four objectives: localized congestion relief, operational improvements, mode shift, and direct emissions reduction. Eligible projects include transit improvements, traffic flow eliminations (bottleneck eliminations, intersection improvements, signal interconnects), bicycle facility projects, direct emission reductions, and other projects.

### **BUILD Transportation Grants Program (US Department of Transportation)**

The US Department of Transportation's Better Utilizing Investments to Leverage Development (BUILD) Grants Program succeeded the TIGER Discretionary Grants Program. BUILD funding supports road, bridges, transit, rail, port or intermodal transportation projects. The program has made \$900 million available for local, regional, and state governments. Successful projects include a \$21 million complete streets project in Mobile, Alabama and \$22 million in bridge reconstruction in Des Moines, Iowa. As most successful BUILD applicants are large-scale projects, long-range and high-cost projects with a strong regional impact; such projects could include improvements to US-41 and east-west connections in Highland Park. Improved pedestrian and cycling infrastructure should be combined with updating bridges, intersections, and major thoroughfares to make the application as competitive as possible.

#### **Coastal Management Grant Program**

The Illinois Department of Nature Resources (IDNR) provides funding to communities along Lake Michigan to enhance coastal public access, recreation, and coastal-dependent economic development. Grants range from \$1,000 to \$100,000 and require a local match.

#### Other Funding Sources

### PeopleForBikes Community Grants Program

The PeopleForBikes Community Grants fund projects supporting bicycling nationally. Since 1999, they've invested \$3.5 million nationally. The grant program is funded by partners in the bicycle industry, such as Cannondale, Giant, Shimano and Trek. In 2019, grant applications were limited to bike park and pump track projects in an effort to get more children on bikes. 2020 may have another theme that could complement MoveHP's mission, goals, and recommendations.

#### Safe Routes to School

The National Center for Safe Routes to School supports the ability of children to safely walk and bike to school. It is part of the University of North Carolina Highway Safety Research Center, and closely works with federal and private sector sponsors. The Illinois Department of Transportation created a program, the Illinois Safe Routes to School Program, to fund infrastructure and non-infrastructure projects to create safer and more enjoyable biking and walking routes to schools. The infrastructure grant program funds physical improvements up to \$200,000, including sidewalk pavement, trail creation, improved signaling, and more. The non-infrastructure grant program funds educational materials, events, data analysis, and other programs, up to \$50,000.

#### 10-Minute Walk Campaign

The 10-Minute Walk Campaign is supported by the National Recreation and Park Association (NRPA). As part of the campaign, the NRPA offers grants and technical assistance to support planning to make high-quality parks accessible within a 10-minute walk of every resident. In 2019, 10 cities received over \$40,000 to work with the NRPA, The Trust for Public Land, and the Urban Land Institute to devise improved walking and biking connections to parks.



#### **AARP Community Challenge Grant**

The AARP offers a grant as part of their Livable Communities Initiative. The program aims to start long-term progress and make immediate improvements in support of residents of all ages. The grant program distributed approximately \$1.6 million total to 159 recipients nationwide. Projects must be dedicated to one of the following objectives: create vibrant public places, demonstrate the tangible value of "smart cities", deliver a range of transportation and mobility options, and support the availability of a range of housing. Projects are graded on the overall impact to make positive changes, the capacity of the application to execute the project, and a degree of innovation in community change.

### **America Walks Community Change Grants**

This program awards grantees \$1,500.00 in community stipends for projects related to creating healthy, active, and engaged places to live, work, and play. Funded projects will increase walking and benefits of walkability in communities, work to grow the walking movement by engaging people and organizations new to the efforts, and take steps towards creating a culture of inclusive health. Projects should be able to demonstrate how they will create healthy, active, and engaged communities that support walking as transportation, health, and recreation.

#### **Public Benefit**

As part of the Planned Development process, projects that request a variation from the Zoning Code are required to provide a "public benefit." A public benefit mean an amenity provided in the form of an improvement, donation or dedication that is not otherwise required as part of the development process and that serves the residents of the Planned Development and the community at large. The City should work with planned development applicants to provide information about bicycle and pedestrian infrastructure projects that my qualify as a public benefit.

#### **Sponsorships**

Sponsorships serve as a potential funding source for bike and pedestrian infrastructure improvements and events. The City should consider the use of sponsorships to financially support bike/walk community events or fund infrastructure improvements such as bike racks.



## **Appendix**

- 1. Complete Streets Policy Draft
- 2. Existing Conditions Report